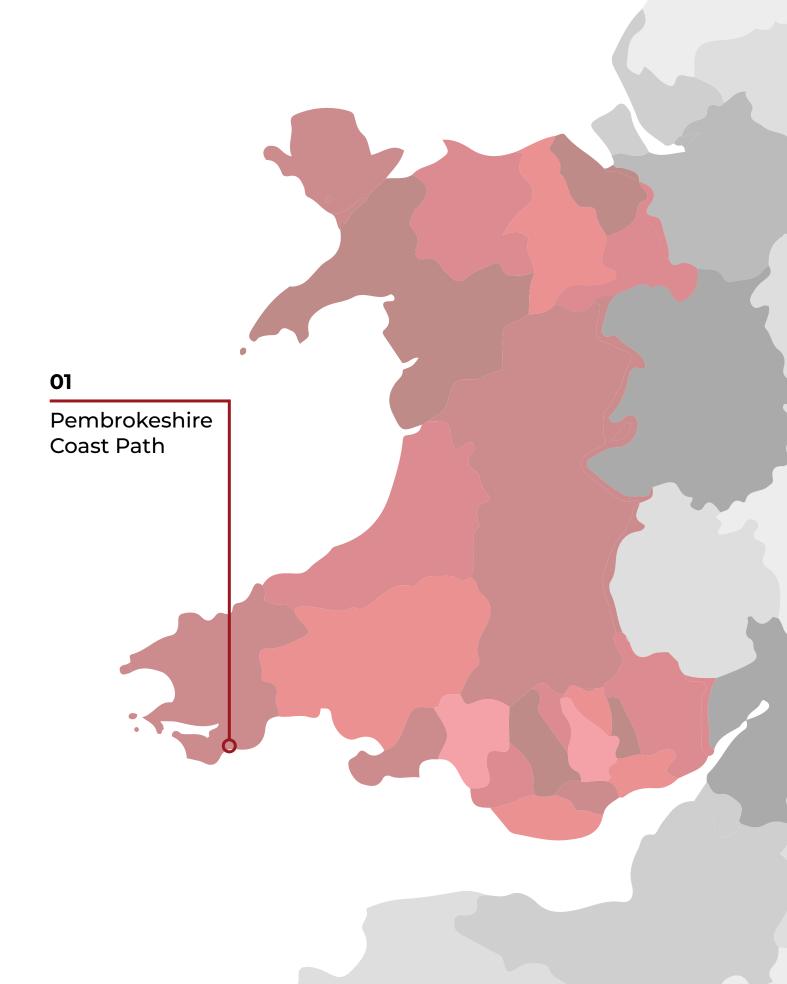
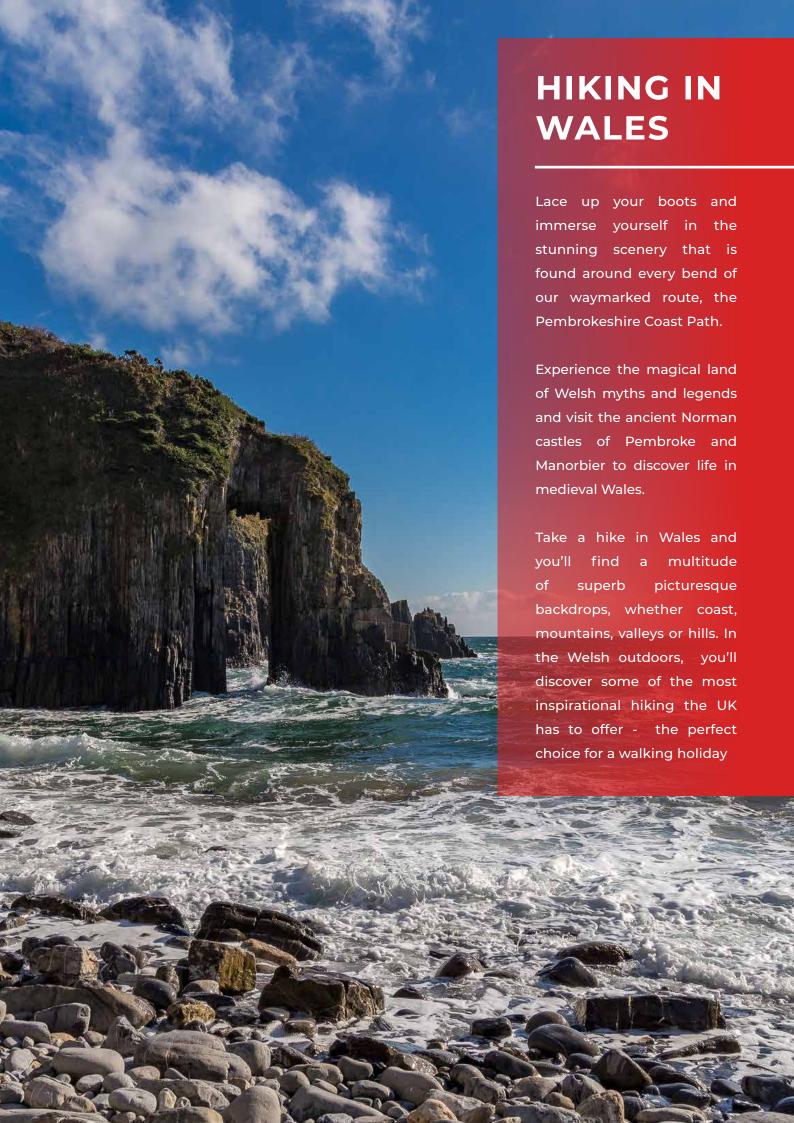
HILWALK TOURS MALES




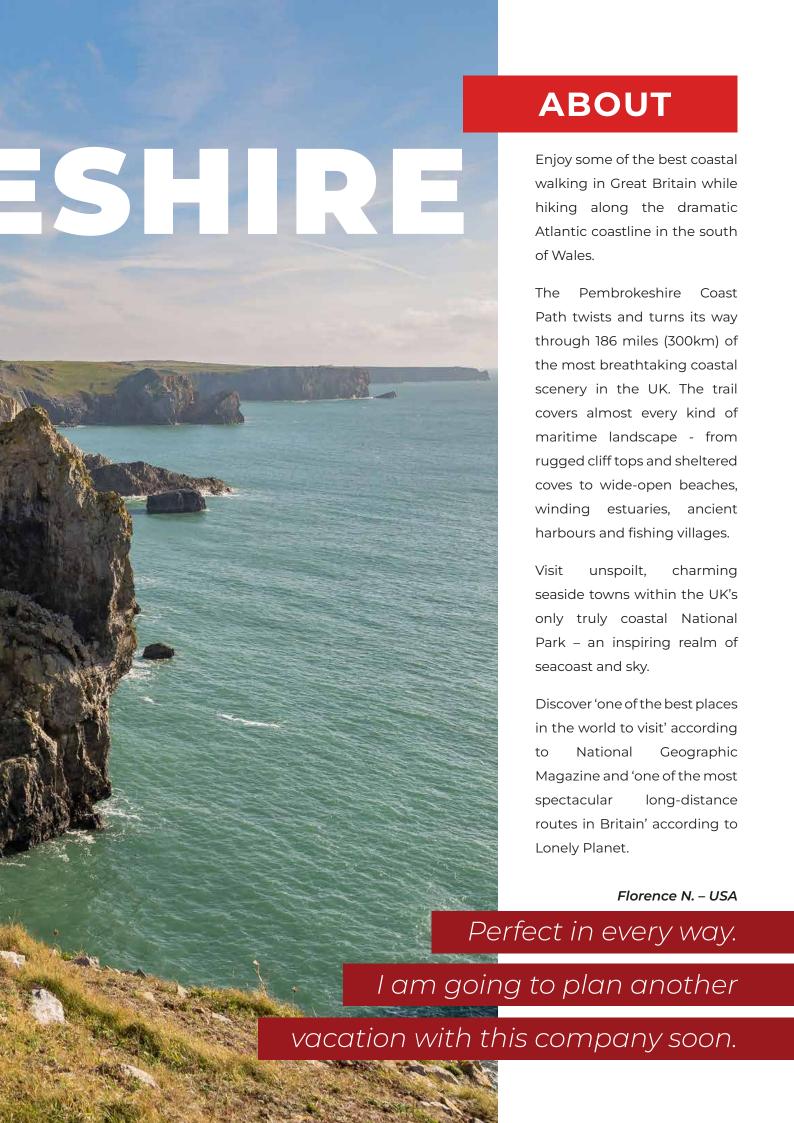
WWW.HILLWALKTOURS.COM

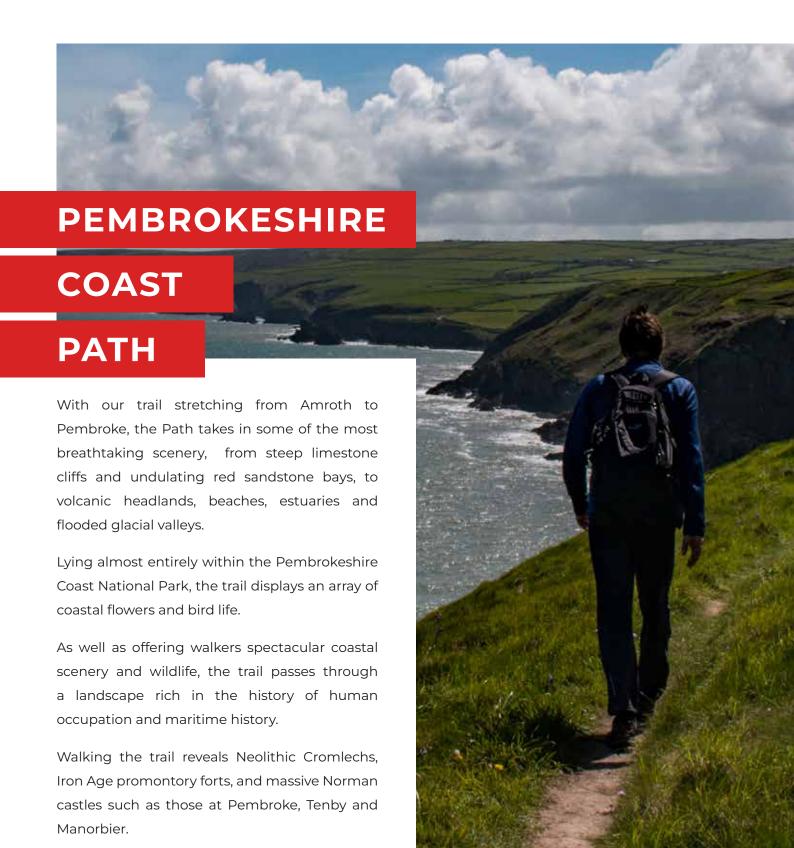
CONTENTS












Take a step back into history and discover the area which was largely forged out of the activities of fishing and farming, as shown by the small coastal settlements and the farmed landscape.

Immerse yourself into classic Welsh myth and legend as you traverse through this historically rich trail.

Our Pembrokeshire Coast Path tours focus on the most popular 90km long Southern section, between Amroth and Pembroke. This section of the trail offers some of the best coastal walking Britain has to offer, passing through charming seaside towns and villages such as Saundersfoot, Tenby, and Manorbier, before finishing at the impressive Norman castle in Pembroke.

The walking on the Pembrokeshire Coast Path is generally not too strenuous. The paths often follow close to the cliff edge leading down to the beach and back up again and are well maintained and signposted. The ascents and descent are said to be the equivalent of climbing Mount Everest, there's one you can tick off the bucket list!





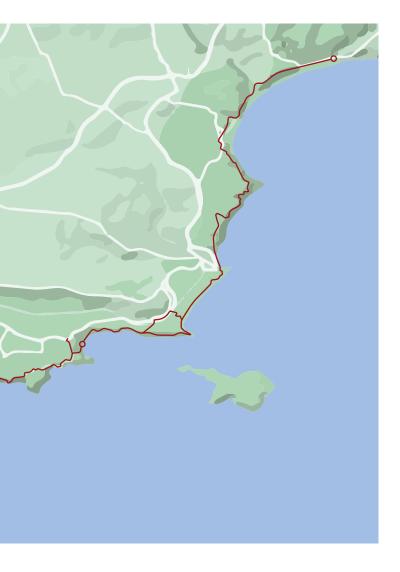




Starting in Amroth, the path follows along a stunning beach and then climbs into the wooded cliff top, from where it follows up and down along cliffs and beaches, passing the lovely seaside resort of Saundersfoot before descending once again at the charming, colourful harbour town of Tenby. From the golden sandy beaches of Tenby, the path climbs to the clifftops once more and offers stunning views, passing the little beach at Skrinkle Haven with it's famous 'church doors' natural feature in the cliffs. The trail continues to hug the cliffs before detouring inland around the Royal Military Range at Manorbier to discover the King's Quoit Cromlech – a Neolithic burial chamber.

From Manorbier beach the trail climbs back up to the cliff tops and passes magical secluded



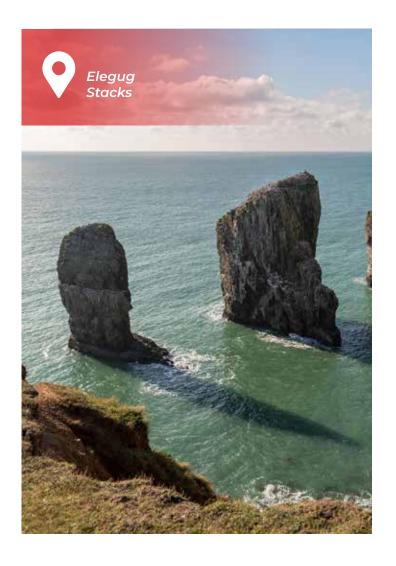



coves and lovely beaches including the beautiful Barafundle beach – often named the best beach in Wales – before reaching Broadhaven South beach. Take in a breath of the fresh sea air when you stop to take a snap that would make anyone jealous. The shorter option of this route leads through the rolling dunes and past the famous lily ponds of Bosherston.

The slightly longer option continues along golden beachs and passes through the rugged military range, towards St. Govan's Chapel, a spectacular hidden gem engraved into the cliff face. You won't want to miss the scenes, when the trail continues towards Angle. Explore the magnificient views over Milfort Haven, one of the deepest natural harbours in the world.

On the final stretch of the trail learn all about the history of the industrial activity that took place centuries before, before finishing off at the impressive and mystical Pembroke Castle.








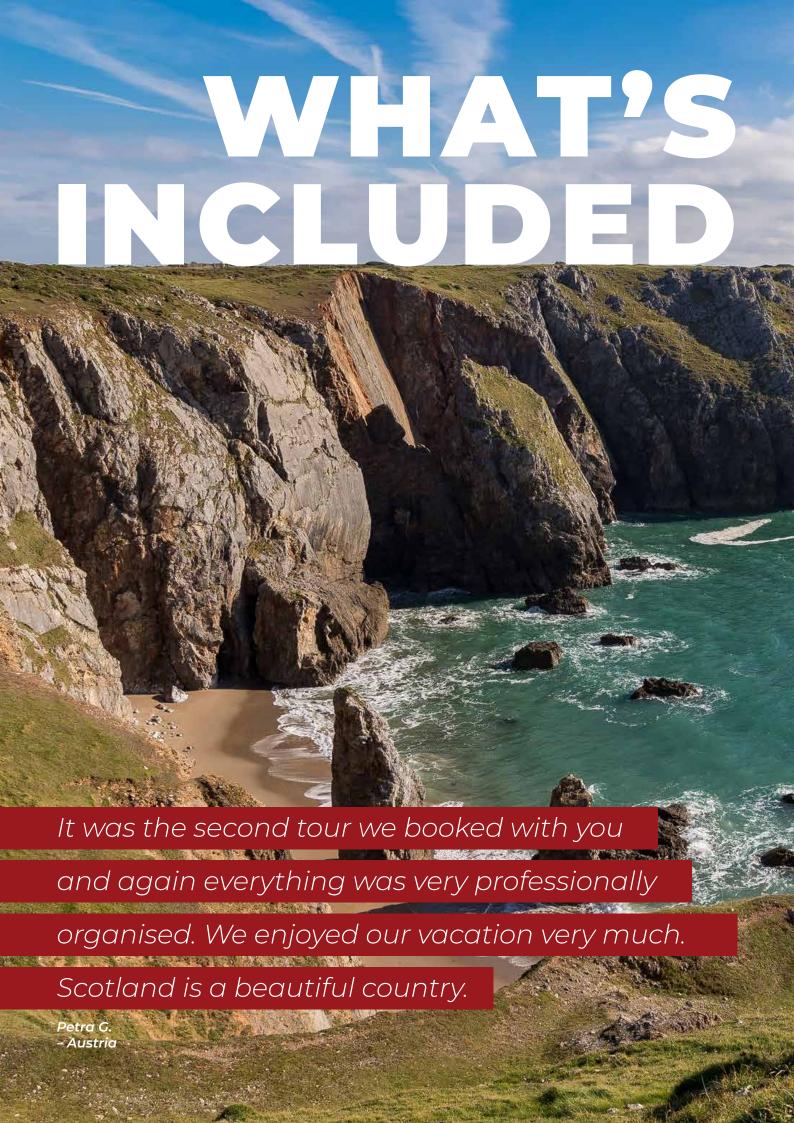














YOUR STAY

Stay in warm, friendly and welcoming guesthouses & hotels offering up a comfortable bed each night and a big breakfast to keep you going each day.

LUGGAGE?

Don't worry, we'll organise your luggage to be transfered to your next accommodation while you're out enjoying the trail!

NAVIGATION

Detailed maps and route note directions written and updated by Hillwalk Tours mean that you never get lost.

ALTERNATIVES

Discover alternative route options devised from the local knowledge of Hillwalk Tours - routes which you may not find in guidebooks.

ESSENTIALS

A waterproof map-case to keep your maps and documents dry, along with useful public transport information to help you plan your travel.

CONTACT

If you need to contact us, we're here 24/7.

ENJOYMENT

Explore local history and culture in our fascinating guides, while discovering the most interesting attractions on the trail along with tips on the best places to eat and drink.



00 353 91 763994
INFO@HILLWALKTOURS.COM
WWW.HILLWALKTOURS.COM



EXPLORE WALES WITH US